

## Maiden Gold Resource at Gabanintha

# Inferred Resource of 600,000 tonnes @ 2.2g/t Au at the Tumblegum South Gold-Copper Prospect

#### <u>Highlights:</u>

- Maiden Mineral Resource Estimate delivers Inferred Mineral Resource of 600,000 tonnes @ 2.2 g/t Au for 42,500 oz Au for the Tumblegum South Gold-Copper Prospect
- Resource Estimation based on 49 reverse circulation drill holes for 5,640 metres
- **Multiple mineralised zones identified**, five lodes used in resource estimation
- **Significant potential to extend** existing mineral resource and testing of further mineralised zones with targeted drilling
- Bryah proceeding with a **mining lease application**
- Bryah has commenced a **formal process to monetise** the Tumblegum South Gold-Copper Prospect given its near-term development potential and proximity to existing gold plants

Bryah Resources Limited ("Bryah" or "the Company") is pleased to announce completion of the maiden mineral resource estimation at the Tumblegum South Gold-Copper Prospect ("Prospect"), located within its Gabanintha Project, approximately 40km south of the town of Meekatharra in central Western Australia (see Figure 1).

#### The Inferred Mineral Resource is 600,000 tonnes @ 2.2 g/t Au for 42,500 ounces gold using a cutoff grade of 0.3g/t Au.

Commenting on the Mineral Resource Estimation, Managing Director, Neil Marston said:

"This maiden mineral resource estimation is an excellent outcome for the Company.

We have identified multiple zones of shallow gold mineralisation, with down dip and along strike extension potential. We are delighted with the overall grade and tonnage for a maiden resource and, given a buoyant outlook for gold, indications are that the prospect has the potential to profitably support open pit mining and trucking to an off-site processing plant. With the current high gold price there is excellent potential for the Company to monetise the prospect, either through an outright sale, or some other form of commercial development.

Address Level 1, 85 Havelock Street West Perth WA 6005 Tel: +61 8 9321 0001 Email: info@bryah.com.au ASX Code: BYH ABN: 59 616 795 245 Shares on issue: 100,873,840 Latest Share Price: \$0.04 Market Capitalisation: \$4.0M Projects

Bryah Basin – Copper, Gold Manganese Gabanintha – Gold, Copper bryah.com.au



We have commenced a formal process to solicit interest in the Tumblegum South Prospect and intend initiating the mining lease application process immediately."

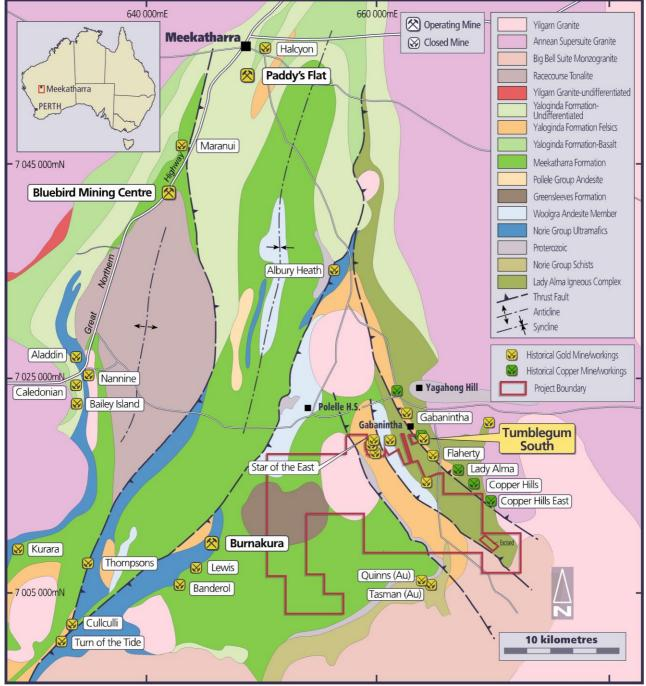
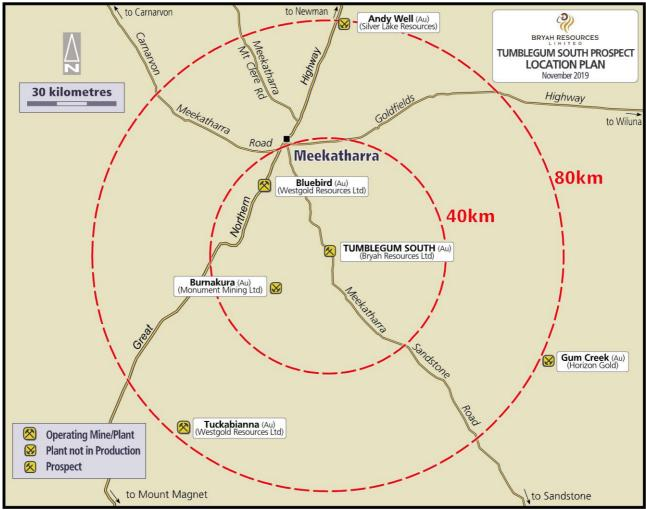


Figure 1 Gabanintha Location Map

Bryah holds a suite of mineral rights over tenements covering 170km<sup>2</sup> (see Figure 1) held by Australian Vanadium Limited (ASX:AVL). The mineral rights held by Bryah are for all minerals, excluding vanadium, titanium, cobalt, chromium, uranium, lithium, tantalum, iron ore and manganese.





The nearest gold processing plants to the Prospect are shown in Figure 2.

Figure 2 Tumblegum South Prospect Location Map

#### 2020 Mineral Resource Estimate (JORC Code 2012)

The Mineral Resource Estimation was completed in accordance with the JORC Code (2012) and is based on 49 reverse circulation (RC) drill holes for a total of 5,640 metres (see Figures 3, 4 & 5).

7 holes were drilled by Yellow Rock Resources Limited (YRR) (re-named Australian Vanadium Limited) during 2013 for 1,571 metres, and 42 holes were drilled by Bryah during 2017 and 2019 for 4,069 metres. The project area is immediately south of open pits of the Gabanintha Gold Mine which were mined between 1987 and 1992 by Dominion Mining Ltd in a Joint Venture with Southern Ventures NL and Black Swan Gold Mines Ltd.

Table 1 summarises the drilling completed at Tumblegum South.



Year	Company	Number of Holes	<b>Total Metres</b>	Hole Series
2013	YRR	7	1,571	GRC1148 - GRC1150; GRC1156 -1159
2017	Bryah	26	2,486	BGRC001 - BGRC026
2019	Bryah	16	1,583	BGRC027 - BGRC042
	TOTAL	49	5,640	

#### Table 1: Reverse Circulation Drilling used for Inferred Mineral Resource

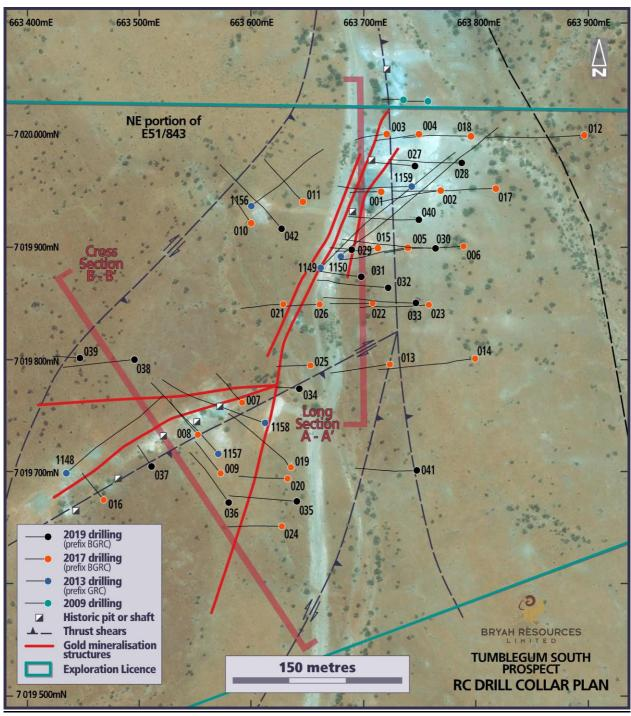


Figure 3 Collar Location Plan



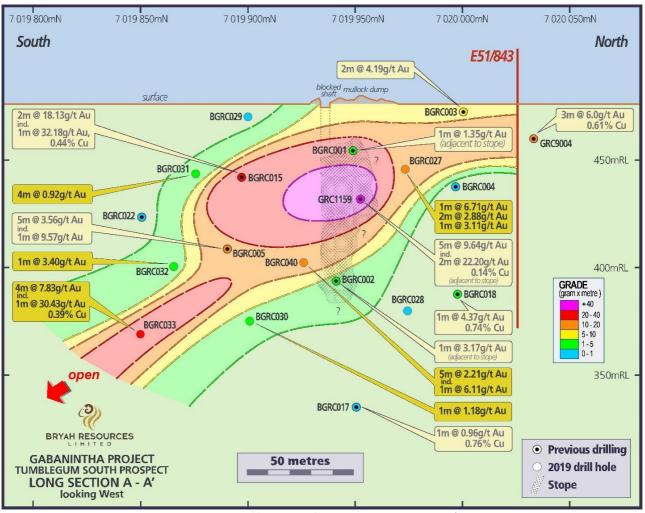


Figure 4 Tumblegum South Prospect Long Section A-A'

#### **Geology**

Drill spacing at Tumblegum South is generally on 25 metre centres, on 25 metre spaced lines, with variable drill directions, due to the presence of two main structural orientations. There is a close-spaced set of northeast–southwest gold-bearing structures, in addition to two gold-bearing structures that are oriented east–west to southwest–northeast.

A conceptual thrust model has been developed that aligns with truncations of magnetic features at Tumblegum South. An aeromagnetic survey flown in 2017 was used to form this interpretation. Dominantly the lithologies are ultramafic (often sheared with talc-carbonate alteration) with some dolerite intrusions and lesser basalts. Geological modelling was completed using Leapfrog Geo<sup>™</sup>. Geology units were numerically modelled using nickel assays as there was a comprehensive dataset for nickel, clearly showing 4 different populations (basalt, gabbro/dolerite, basaltic komatiite, serpentinised peridotite from low to high nickel). Previous reports from Dominion Mining Ltd prepared during mining of the Gabanintha open pits to the north, YRR and Bryah geologists also note that gold is hosted in two main styles.



These are:

- 1. Biotite–Quartz–Carbonate+/-Pyrite+/-Chalcopyrite lode within talc-carbonate altered ultramafics or at the contact of ultramafic and dolerite; and
- 2. A quartz vein system within the intrusive dolerites or through the massive basalt units marginal to sheared ultramafics.

The presence of abundant biotite alteration in some mineralised intersections suggests there is a potassic alteration component to the gold system in addition to vein hosted gold–copper.

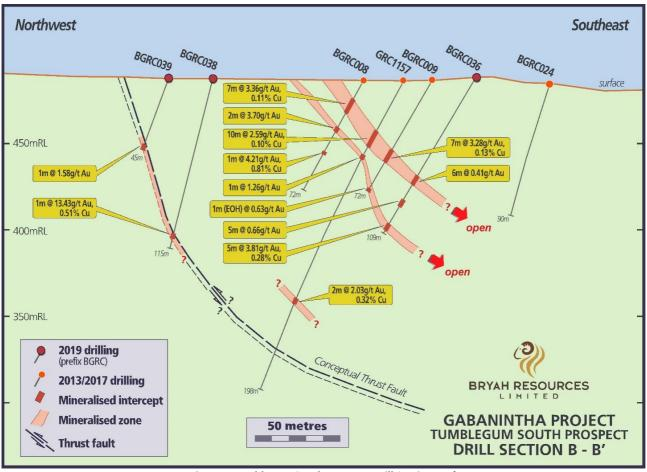


Figure 5 Tumblegum South Prospect Drill Section B-B'

#### **Gold, Copper and Silver Estimation**

Five gold lodes were modelled in Leapfrog Geo<sup>™</sup> using the vein system function for zones tagged at a cut-off above 0.3 g/t Au. Some lower grades were occasionally included as internal waste within the shears or where arsenic, copper, silver and/or tungsten indicated continuity of the host structure. All lodes were tagged in the database during geological modelling. This tagging was then used to create composites, complete variography and run Ordinary Kriging estimations for gold, copper and silver in GEOVIA Surpac<sup>™</sup> software. A summary of all assay results included in the mineral resource is shown at Appendix 1.



The block model was created using the parameters shown in Table 2 below.

	X	Y	Z
Minimum Coordinates	7019525	663350	230
Maximum Coordinates	7020025	663900	500
Estimation Block Size	20	10	5
Min. Block Size	0.625	0.625	0.625
Rotation	0	0	0

#### Table 2: Block Model parameters

Visual examination of the block grades compared to the drill hole grades was done to ensure the estimation is reasonable. In addition, gold, copper and silver were also estimated in the model using inverse distance methods with the same search orientations and sample numbers for each lode as a verification process for the estimation produced by the Ordinary Kriging method. Results were comparable within an acceptable tolerance.

#### **Block Model Report**

The location of each of the lodes described in this section are shown in Figure 3 above. In summary, Min1, Min4 and Min5 are northeast-southwest lodes while Min2 and Min3 are southwest-northeast and east-west lodes respectively.

The total Inferred Mineral Resource is estimated at 600,000 tonnes at 2.2 g/t Au, 0.2% Cu and 1.5 g/t Ag for 42,500 oz Au.

See Table 3 below for details of the Mineral Resource using a 0.3 g/t Au cut-off.<sup>1</sup>

Lode	Tonnes	Au ppm	Au Oz	Cu ppm	Ag ppm
Min1	194,608	2.61	16,560	2879	2.29
Min2	220,764	2.74	19,440	2084	1.58
Min3	160,046	1.28	6,590	1000	0.72
Min4	30,417	1.46	1,420	413	0.39
Min5	7,212	1.53	340	611	0.42
TOTAL	615,880	2.24	44,350	1966	1.52

#### Table 3: Tumblegum South - Total Inferred Mineral Resource Inventory by lode (0.3 g/t Au cut-off)

<sup>1 -</sup> Note the final stated Inferred Mineral Resource is rounded, to reflect the uncertainty inherent in Inferred Mineral Resources



At a 1.0 g/t Au cut-off the total Inferred Mineral Resource is estimated at 500,000 tonnes at 2.6 g/t Au, 0.2% Cu and 1.6 g/t Ag for 41,700 oz Au.

See Table 4 below for details of the Mineral Resource using a 1.0g/t cut-off.

Lode	Tonnes	Au ppm	Au Oz	Cu ppm	Ag ppm
Min1	169,107	2.89	15,710	3095	2.43
Min2	196,565	2.99	18,900	2211	1.68
Min3	99,470	1.68	5,370	1215	0.83
Min4	30,241	1.46	1,420	414	0.39
Min5	3,956	2.39	300	687	0.38
TOTAL	499,338	2.60	41,700	2191	1.67

#### Table 4: Tumblegum South - Total Inferred Mineral Resource Inventory by lode (1.0 g/t Au cut-off)

#### **Follow-Up Activities**

The Company's core focus remains exploration of its 100% owned Bryah Basin Project, including drilling at the highly prospective Windalah copper-gold target in H1 2020. As such the Company intends to immediately commence a process to realise the value in the Tumblegum South Prospect, either through an outright sale or some other form of commercial arrangement that would lead to mining.

The Company will also initiate the process to apply for a Mining Lease over the Tumblegum South Prospect.

The Company also intends to submit a number of samples to a laboratory for cyanide leaching testwork.

The board of directors of Bryah Resources Limited has authorised this announcement to be given to the ASX.

For further information, please contact: Neil Marston Managing Director Tel: +61 9321 0001



#### About Bryah Resources Limited

Bryah Resources Limited is a copper-gold-manganese focused explorer with 2 projects located in central Western Australia, being the 1,135km<sup>2</sup> Bryah Basin Project and the 170km<sup>2</sup> Gabanintha Project.

The Bryah Basin is host to the high-grade copper-gold mines at DeGrussa, discovered by Sandfire Resources NL in 2009, and at Horseshoe Lights, which was mined until 1994. The Bryah Basin also has several historical and current manganese mines including the recently acquired Horseshoe South mine. The Company has secured a joint venture agreement with OM (Manganese) Limited in respect to its manganese rights only in respect to approximately 660 km<sup>2</sup> of its Bryah Basin tenement holdings.

At Gabanintha, Bryah holds the rights to all minerals except Vanadium, Uranium, Cobalt, Chromium, Titanium, Lithium, Tantalum, Manganese & Iron Ore (Excluded Minerals). Australian Vanadium Limited retains 100% rights in the Excluded Minerals on the Gabanintha Project.

#### **Competent Persons Statement**

The information in this announcement that relates to Exploration Results is based on information compiled by Mr Tony Standish, who is a Member of the Australian Institute of Geoscientists. Mr Standish is a consultant to Bryah Resources Limited ("the Company"). Mr Standish has sufficient experience which is relevant to the style of mineralisation and type of deposit under consideration and to the activity which he is undertaking to qualify as a Competent Person as defined in the 2012 Edition of the 'Australasian Code for Reporting of Exploration Results, Mineral Resources and Ore Reserves'. Mr Standish consents to the inclusion in this announcement of the matters based on his information in the form and context in which it appears.

#### Competent Person Statement — Mineral Resource Estimation

The information in this announcement that relates to Mineral Resources is based on and fairly represents information compiled by Mr Ashley Jones, Consultant with Kamili Geology Pty Ltd. Mr Jones is a member of the Australasian Institute of Mining and Metallurgy (AusIMM). Mr Jones has sufficient experience of relevance to the styles of mineralisation and types of deposits under consideration, and to the activities undertaken to qualify as Competent Persons as defined in the 2012 Edition of the Joint Ore Reserves Committee (JORC) Australasian Code for Reporting of Exploration Results, Mineral Resources and Ore Reserves. Mr Jones consent to the inclusion in this announcement of the matters based on their information in the form and context in which they appear.

#### Forward Looking Statements

This report may contain certain "forward-looking statements" which may not have been based solely on historical facts, but rather may be based on the Company's current expectations about future events and results. Where the Company expresses or implies an expectation or belief as to future events or results, such expectation or belief is expressed in good faith and believed to have a reasonable basis. However, forward looking statements are subject to risks, uncertainties, assumptions and other factors which could cause actual results to differ materially from future results expressed, projected or implied by such forward-looking statements. Readers should not place undue reliance on forward looking information. The Company does not undertake any obligation to release publicly any revisions to any "forward looking statement" to reflect events or circumstances after the date of this report, or to reflect the occurrence of unanticipated events, except as may be required under applicable securities laws.



Hole ID	East	North	RL	Total Depth (m)	Dip	Azimuth	m From	m To	Interval (m)	Au ppm	Ag ppm	Cu ppm	Lode
BGRC001	663,715	7,019,950	483.9	54	-60	270	27	33	6	0.53	0.56	990	
BGRC002	663,768	7,019,951	483.1	114	-60	270	101	105	4	1.73	14.30	22,141	
BGRC003	663,720	7,020,001	482.5	54	-60	270	7	11	4	2.31	2.69	9,195	
BGRC004	663,749	7,020,001	482.5	72	-60	270	48	49	1	0.32	1.40	1,887	
BGRC005	663,739	7,019,900	484.3	114	-60	270	84	91	7	2.65	2.56	4,139	
BGRC015	663,712	7,019,899	484.9	72	-60	270	45	48	3	12.18	2.28	2,485	
BGRC017	663,817	7,019,953	482.0	180	-60	270	165	166	1	0.96	5.90	7,635	
BGRC018	663,795	7,019,999	481.1	120	-60	270	105	107	2	2.34	3.88	3,792	
BGRC019	663,634	7,019,703	484.4	150	-60	270	33	36	3	0.05	-	91	
BGRC020	663,632	7,019,694	484.5	90	-60	270	30	33	3	0.01	-	158	
BGRC024	663,627	7,019,651	484.2	90	-60	270	48	51	3	0.00	-	44	
BGRC025	663,652	7,019,795	482.8	60	-60	270	41	44	3	0.01	0.25	118	min1
BGRC026	663,660	7,019,849	483.4	60	-60	270	22	23	1	0.14	0.50	402	min1
BGRC027	663,745	7,019,973	482.7	73	-60	270	58	59	1	0.16	0.60	624	
BGRC028	663,787	7,019,975	481.9	127	-60	270	112	113	1	0.28	0.25	238	
BGRC029	663,689	7,019,898	484.8	40	-60	270	21	23	2	0.13	0.43	788	
BGRC030	663,764	7,019,899	484.4	151	-60	270	121	122	1	1.17	1.50	1,808	
BGRC031	663,698	7,019,874	484.9	73	-60	270	48	49	1	0.43	0.25	502	
BGRC032	663,721	7,019,864	485.6	116	-60	270	77	79	2	0.34	1.15	559	
BGRC033	663,746	7,019,850	484.8	157	-60	270	117	124	7	4.61	2.64	1,484	
BGRC034	663,642	7,019,774	482.6	40	-60	270	30	33	3	0.00	0.90	64	
BGRC040	663,749	7,019,924	484.4	121	-60	270	92	95	3	2.75	1.80	2,421	
GRC1149	663,662	7,019,882	484.8	300	-60	270	61	67	6	0.22	0.43	716	
GRC1159	663,743	7,019,954	483.1	116	-60	270	58	63	5	9.64	2.90	1,852	
BGRC007	663,591	7,019,762	484.2	66	-60	270	0	3	3	0.23	10.00	307	
BGRC008	663,553	7,019,733	486.0	72	-60	270	13	21	8	2.98	1.12	1,080	
BGRC009	663,573	7,019,698	486.1	72	-60	270	47	54	7	3.27	0.68	1,285	
BGRC016	663,468	7,019,675	483.9	56	-60	270	15	17	2	0.25	1.50	1,201	
BGRC019	663,634	7,019,703	484.4	150	-60	270	60	63	3	0.84	0.67	1,981	
BGRC020	663,632	7,019,694	484.5	90	-60	270	74	77	3	3.53	1.77	2,668	
BGRC034	663,642	7,019,774	482.6	40	-60	270	6	9	3	0.01	0.80	234	min2
BGRC035	663,640	7,019,673	483.1	115	-60	270	87	90	3	0.10	0.80	133	
BGRC036	663,579	7,019,673	487.8	109	-60	270	67	73	6	0.41	0.85	869	
BGRC037	663,511	7,019,704	486.6	46	-60	270	22	25	3	0.22	0.25	21	
GRC1157	663,570	7,019,716	485.7	198	-60	270	33	44	11	2.42	0.55	937	
GRC1158	663,612	7,019,743	484.4	198	-60	270	31	36	5	8.72	9.10	30,512	

#### Appendix 1 – Collar and Intercept details for Inferred Mineral Resource

Address Level 1, 85 Havelock Street West Perth WA 6005



Hole ID	East	North	RL	Total Depth (m)	Dip	Azimuth	m From	m To	Interval (m)	Au ppm	Ag ppm	Cu ppm	Lode
BGRC008	663,553	7,019,733	486.0	72	-60	270	31	33	2	3.69	0.25	449	
BGRC009	663,573	7,019,698	486.1	72	-60	270	71	72	1	0.63	0.25	1,057	
BGRC019	663,634	7,019,703	484.4	150	-60	270	68	70	2	1.48	0.75	1,348	
BGRC020	663,632	7,019,694	484.5	90	-60	270	85	87	2	1.23	0.88	1,592	
BGRC036	663,579	7,019,673	487.8	109	-60	270	99	106	7	2.82	2.24	2,153	min3
GRC1148	663,434	7,019,699	485.7	255	-60	270	63	65	2	0.38	0.16	242	
GRC1157	663,570	7,019,716	485.7	198	-60	270	50	51	1	1.26	0.25	312	
GRC1158	663,612	7,019,743	484.4	198	-60	270	38	39	1	0.33	0.14	122	
BGRC017	663,817	7,019,953	482.0	180	-60	270	169	170	1	0.98	0.25	688	
BGRC027	663,745	7,019,973	482.7	73	-60	270	69	70	1	3.10	0.80	2,062	
BGRC030	663,764	7,019,899	484.4	151	-60	270	127	128	1	0.54	0.25	165	
BGRC031	663,698	7,019,874	484.9	73	-60	270	58	62	4	0.92	0.25	208	
BGRC032	663,721	7,019,864	485.6	116	-60	270	104	105	1	3.39	0.50	285	min4
BGRC033	663,746	7,019,850	484.8	157	-60	270	139	140	1	0.70	0.25	96	
BGRC040	663,749	7,019,924	484.4	121	-60	270	96	97	1	2.71	0.90	774	
GRC1159	663,743	7,019,954	483.1	116	-60	270	78	79	1	0.39	0.11	124	
BGRC001	663,715	7,019,950	483.9	54	-60	270	13	14	1	1.35	0.25	953	
BGRC015	663,712	7,019,899	484.9	72	-60	270	27	31	4	0.17	0.25	397	
BGRC027	663,745	7,019,973	482.7	73	-60	270	24	25	1	6.71	0.25	717	
BGRC028	663,787	7,019,975	481.9	127	-60	270	67	68	1	0.54	1.30	247	an in F
BGRC031	663,698	7,019,874	484.9	73	-60	270	12	13	1	0.12	0.25	273	min5
BGRC032	663,721	7,019,864	485.6	116	-60	270	54	57	3	0.12	1.80	196	
BGRC033	663,746	7,019,850	484.8	157	-60	270	96	99	3	0.10	1.00	336	
GRC1150	663,679	7,019,892	484.8	300	-60	50	31	32	1	0.47	0.16	672	



## Gabanintha Mineral Resource Estimate (Tumblegum South Prospect)

### JORC Code, 2012 Edition – Table 1 Exploration Results

#### Section 1 Sampling Techniques and Data

Criteria	JORC Code explanation	Commentary
Sampling techniques	<ul> <li>Nature and quality of sampling (e.g. cut channels, random chips, or specific specialised industry standard measurement tools appropriate to the minerals under investigation, such as down hole gamma sondes, or handheld XRF instruments, etc). These examples should not be taken as limiting the broad meaning of sampling.</li> <li>Include reference to measures taken to ensure sample representivity and the appropriate calibration of any measurement tools or systems used.</li> <li>Aspects of the determination of mineralisation that are Material to the Public Report.</li> <li>In cases where 'industry standard' work has been done this would be relatively simple (e.g. 'reverse circulation drilling was used to obtain 1 m samples from which 3 kg was pulverised to produce a 30 g charge for fire assay'). In other cases, more explanation may be required, such as where there is coarse gold that has inherent sampling problems. Unusual commodities or mineralisation types (e.g. submarine nodules) may warrant disclosure of detailed information.</li> </ul>	<ul> <li>At Tumblegum South, Bryah Resources Limited (Bryah) drilled angled Reverse Circulation (RC) drill holes in 2017 (26 holes for 2,486 m) and 2019 (16 holes for 1,583 m). RC holes were drilled by Yellow Rock Resources (YRR) (now Australian Vanadium Limited) in 2013 (7 holes for 1,571 m).</li> <li>RC drilling was drilled to generally accepted industry standard producing 1 metre samples which were collected beneath the cyclone and then passed through a cone splitter (2019, 2013) or riffle splitter (2017).</li> <li>The splitter reject sample was collected into plastic buckets and laid out on the ground in 10-20m rows (BGRC001 - BGRC030), then collected in green plastic bags and stored in rows at the drill site (BGRC031 - BGRC042). Green plastic bags for reject drill cuttings were used for the 2013 drilling (GRC1148 – GRC1150; GRC1156 – GRC1159).</li> <li>2013 holes were sampled directly from 1 metre calico splits from the rig cone splitter. 2017 and 2019 holes were sampled as initial 3 metre composites using a PVC spear to produce an approximate representative 3kg sample into prenumbered calico sample bags. In 2019 where geological logging indicated mineralisation, 1 metre cone split samples from the rig were submitted directly, instead of composites. Intervals that appeared mineralised, along with an approximate 3 metre margin, were collected as 1 metre samples from the RC rig splitter.</li> <li>From the 2017 and 2019 drilling anomalous 3 metre composites (returning greater than 0.2 g/t Au) have been individually assayed using the 1m samples which were collected beneath the RC rig cyclone and passed through the splitter.</li> <li>The full length of each hole drilled was sampled.</li> <li>All Bryah samples collected were submitted to a contract commercial laboratory for drying, crushing and homogenising the sample to produce a 50g charge for fire assay and a separate sample for multi-element analysis using 4 Acid Digest with ICP-OES finish.</li> </ul>
Drilling techniques	• Drill type (e.g. core, reverse circulation, open-hole hammer, rotary air blast, auger, Bangka, sonic, etc) and details (e.g. core diameter, triple or standard tube, depth of diamond tails, face-sampling bit or other type, whether core is oriented and if so, by what method, etc).	<ul> <li>Bryah's Reverse Circulation (RC) holes were drilled with a contract RC drilling rig.</li> <li>All RC holes were drilled using a 140 mm face-sampling drilling bit.</li> </ul>
Address Loval 1 PE Llov	Page 12 of 22	Tel: (61.8.0221.0001



Criteria	JORC Code explanation	Commentary
Drill sample recovery	<ul> <li>Method of recording and assessing core and chip sample recoveries and results assessed.</li> <li>Measures taken to maximise sample recovery and ensure representative nature of the samples.</li> <li>Whether a relationship exists between sample recovery and grade and whether sample bias may have occurred due to preferential loss/gain of fine/coarse material.</li> </ul>	<ul> <li>In 2013 the RC samples were not weighed or measured for recovery. 2017 calico samples submitted to the laboratory were weighed, but no qualitative record of drill recoveries or sample condition were made at the drill site. 2019 samples were qualitatively described for recovery.</li> <li>To ensure maximum sample recovery and the representivity of the samples, an experienced Company geologist was present during drilling to monitor the sampling process. Any issues were immediately rectified.</li> <li>Sample recovery was recorded by the Company geologist and this was based on how much of the sample is returned from the cyclone and cone splitter. This is recorded as good, fair, poor or no sample.</li> <li>Bryah is satisfied that the RC holes have taken a sufficiently representative sample of the mineralisation and minimal loss of fines has occurred in the RC drilling resulting in minimal sample bias.</li> <li>No twin RC drill holes have been completed to assess sample bias.</li> <li>At this stage no investigations have been made into whether there is a relationship between sample recovery and grade.</li> <li>Three metre composite spear samples used for initial assay were replaced by one metre individual splits in all zones returning Au greater than 0.2 g/t in the composite.</li> </ul>
Logging	<ul> <li>Whether core and chip samples have been geologically and geotechnically logged to a level of detail to support appropriate Mineral Resource estimation, mining studies and metallurgical studies.</li> <li>Whether logging is qualitative or quantitative in nature. Core (or costean, channel, etc) photography.</li> <li>The total length and percentage of the relevant intersections logged.</li> </ul>	<ul> <li>All the 1m RC samples were sieved and representative washed chip sample collected into 20 compartment chip trays for geological logging of colour, weathering, lithology, texture, alteration and mineralisation.</li> <li>RC logging is both qualitative and quantitative in nature.</li> <li>All chip trays from the 2017 and 2019 drilling have been returned to Perth for storage in company storage. 2017 chip trays have all been photographed.</li> <li>The total length of all the RC holes were logged. Where no sample was returned due to cavities/voids it was recorded as such.</li> <li>Magnetic susceptibility readings were collected for each 1 metre sample (calico or green plastic bag), recorded with sampling data and transcribed into digital format for the 2019 drilling. It was not recorded during earlier drill campaigns.</li> <li>In 2019 the fine residue from sieving chips was collected in 38um plastic zip-lock bags and tested utilizing portable XRF analysis at the Bryah field camp to assist in field interpretation of lithology. 2017 composite samples were analysed by the commercial laboratory using portable XRF on the pulps prepared for fire assay analysis.</li> </ul>
Sub-sampling techniques and sample preparation	<ul> <li>If core, whether cut or sawn and whether quarter, half or all core taken.</li> <li>If non-core, whether riffled, tube sampled, rotary split, etc and whether</li> </ul>	<ul> <li>Sampling technique:         <ul> <li>All RC samples from the RC rig were collected in the cyclone and then passed through a splitter (cone splitters in 2013 and 2019; riffle splitter in</li> </ul> </li> </ul>



Criteria	JORC Code explanation	Commentary
	<ul> <li>sampled wet or dry.</li> <li>For all sample types, the nature, quality and appropriateness of the sample preparation technique.</li> <li>Quality control procedures adopted for all sub-sampling stages to maximise representivity of samples.</li> <li>Measures taken to ensure that the sampling is representative of the in-situ material collected, including for instance results for field duplicate/second-half sampling.</li> <li>Whether sample sizes are appropriate to the grain size of the material being sampled.</li> </ul>	<ul> <li>2017).</li> <li>The samples were generally dry, and all attempts were made to ensure the collected samples were dry. Sample dryness was recorded for every metre in 2019. No record of sample dryness was made for the 2013 and 2017 drilling.</li> <li>The cyclone and splitter were cleaned with compressed air at the end of every 6 m RC drill rod.</li> <li>The sample sizes were appropriate to correctly represent the mineralisation based on the style of mineralisation, the thickness and consistency of intersections, the sampling methodology and percent value assay ranges for the primary elements.</li> <li>Quality Control Procedures – 2017, 2019</li> <li>A duplicated sample was collected every 50 samples for the 3 m composites.</li> <li>Certified Reference Material (CRM) samples were inserted in the field every 50 samples containing a range of gold and base metal values.</li> <li>Blank crushed basalt ("Bunbury basalt") material was inserted in the field every 50 samples.</li> <li>Overall QAQC insertion rate of 1:16.6 samples</li> <li>Laboratory repeats taken and standards inserted at pre-determined level specified by the laboratory.</li> <li>Sample preparation occurred in the Intertek (Maddington, WA) laboratory.</li> <li>The samples were weighed and dried, then crushed to -2mm using a jaw crusher, and pulverised to -75 microns for a 50g Lead collection Fire Assay to create a homogeneous sub-sample. The pulp samples were also analysed for a suite of 33 elements using 4 Acid Digest with ICP-OES.</li> <li>The sample sizes are considered appropriate to correctly represent the gold mineralisation based on the style of mineralisation, the thickness and consistency of intersections, the sampling methodology and the assay value ranges expected for both gold and copper.</li> </ul>
Quality of assay data and laboratory tests	<ul> <li>The nature, quality and appropriateness of the assaying and laboratory procedures used and whether the technique is considered partial or total.</li> <li>For geophysical tools, spectrometers, handheld XRF instruments, etc, the parameters used in determining the analysis including instrument make and model, reading times, calibrations factors applied and their derivation, etc.</li> </ul>	<ul> <li>Duplicates of every 50<sup>th</sup> 3 m composite and samples containing standards and blanks were included in the analyses during 2017 and 2019. Field duplicates of the rig splitter sampling is not employed, though submission of both 3 metres speared composites with results being verified by submission of 1 metre rig splits validates the repeatability of the significant gold intercepts.</li> <li>All samples from the 2017 and 2019 programs were assayed for gold using fire assay on a 50 gram charge. Multi-element data on the 1 metre split samples was</li> </ul>



Criteria	JORC Code explanation	Commentary
	<ul> <li>Nature of quality control procedures adopted (e.g. standards, blanks, duplicates, external laboratory checks) and whether acceptable levels of accuracy (i.e. lack of bias) and precision have been established.</li> </ul>	<ul> <li>collected using ICP-OES after a 4 acid digest. Gold, silver, lead, zinc and copper were analysed in 2013 using Aqua Regia digest with an ICP-MS finish. Samples with greater than 500 ppb gold in the 2013 analysis were also analysed by AAS finish to resolve the higher gold values. These methods are all considered appropriate for full determination of assay values.</li> <li>Portable XRF used by Intertek Genalysis in 2017 was an InnovX Delta Premium HCR portable XRF (pXRF) on soil mode, set to 10 seconds per beam for multielement data. The Portable XRF used at the Bryah field camp in 2019 was on soil mode with 20 seconds per beam for multi-element data.</li> </ul>
Verification of sampling and assaying	<ul> <li>The verification of significant intersections by either independent or alternative company personnel.</li> <li>The use of twinned holes.</li> <li>Documentation of primary data, data entry procedures, data verification, data storage (physical and electronic) protocols.</li> <li>Discuss any adjustment to assay data.</li> </ul>	<ul> <li>Significant intersections have been independently verified by alternative company personnel.</li> <li>The use of twinned holes has not been implemented.</li> <li>The Competent Person has visited the site and supervised the drilling and sampling process in the field.</li> <li>All primary data related to logging and sampling are captured on paper logs and entered into validating Excel templates prior to load to the Company SQL database by Bryah's Database Manager.</li> <li>All paper copies of data have been stored.</li> <li>No adjustments or calibrations were made to any assay data, apart from resetting below detection values to half positive detection.</li> </ul>
Location of data points	<ul> <li>Accuracy and quality of surveys used to locate drill holes (collar and down-hole surveys), trenches, mine workings and other locations used in Mineral Resource estimation.</li> <li>Specification of the grid system used.</li> <li>Quality and adequacy of topographic control.</li> </ul>	<ul> <li>All collars were initially located by the Competent Geologist using a conventional hand-held GPS.</li> <li>Following completion of the drilling in 2017 and 2019 the hole collars were independently surveyed by a Licensed Surveyor from RM Surveys using a real time kinematic differential GPS for accurate collar location and RL with the digital data entered directly into the company Access database. 2013 drill positions were recorded by the supervising geologists at the time and are accurate to about 3 metres, being picked up using a handheld GPS.</li> <li>Downhole surveys were completed on all the RC drill holes by the drillers. They used a Reflex EZ-Shot gyro downhole multi-shot tool to collect the surveys every 30m down the hole during 2019 and 2017. A Reflex single-shot camera was used in 2013 at about 3 rods down hole, then every 100 m downhole, with an end of hole survey also taken. Due to strong magnetics in some of the rocks at Tumblegum South some single-shot camera surveys were not used during interpretation as the azimuth reading was implausible.</li> <li>The grid system for the Tumblegum South Prospect is MGA_GDA94 Zone 50.</li> </ul>



Criteria	JORC Code explanation	Commentary
Data spacing and distribution	<ul> <li>Data spacing for reporting of Exploration Results.</li> <li>Whether the data spacing and distribution is sufficient to establish the degree of geological and grade continuity appropriate for the Mineral Resource and Ore Reserve estimation procedure(s) and classifications applied.</li> <li>Whether sample compositing has been applied.</li> </ul>	<ul> <li>Drill spacing in key areas is on about 25 metre line spacings by 25 m drill centres.</li> <li>The drill spacing is now considered sufficient to establish the degree of geological and grade continuity applied under the 2012 JORC code. Sample compositing was been applied to parts of this drilling program, with 1m samples collected composited to 3m composites by spear sampling of the reject material from the rig. Composite sampling was repeated/replaced with 1 metre rigsplit samples where Au greater than 0.2 g/t was returned.</li> </ul>
Orientation of data in relation to geological structure	<ul> <li>Whether the orientation of sampling achieves unbiased sampling of possible structures and the extent to which this is known, considering the deposit type.</li> <li>If the relationship between the drilling orientation and the orientation of key mineralised structures is considered to have introduced a sampling bias, this should be assessed and reported if material.</li> </ul>	<ul> <li>The attitude of the lithological units is predominantly Easterly dipping to subvertical. Therefore, most holes were drilled with an azimuth of 270 degrees to the West to intersect the structures at right angles to the orientation of the lithological units. Some holes were drilled in other orientations to intersect specific mineralised structures, but always approximately orthogonal to the strike of the structure. Due to locally varying intersection angles between drillholes and lithological units all results are defined as downhole widths.</li> <li>No drilling orientation and sampling bias has been recognized at this time and it is not considered to have introduced a sampling bias.</li> </ul>
Sample security	The measures taken to ensure sample security.	<ul> <li>The calico samples are packed into polyweave sacks and then placed inside sealed Bulker Bags. The Bulker Bags are then delivered to a 3<sup>rd</sup> party dispatch point in Meekatharra by Company staff.</li> <li>Chain of Custody was managed by the Company.</li> <li>The samples were transported to the relevant Perth laboratory by professional transport companies, or company personnel.</li> <li>Once received at the laboratory, samples were stored in a secure yard until analysis.</li> <li>The lab receipts received samples against the sample dispatch documents and issues a reconciliation report for every sample batch.</li> <li>Sample security was not considered a significant risk to the project.</li> </ul>
Audits or reviews	• The results of any audits or reviews of sampling techniques and data.	<ul> <li>The Company database has been compiled from primary data by independent database consultants and was based on original assay data and historical database compilations.</li> <li>A regular review of the data and sampling techniques is carried out internally.</li> </ul>



#### Section 2 Reporting of Exploration Results

(Criteria listed in the preceding section also apply to this section.)

Criteria	JORC Code explanation	Commentary
Mineral tenement and land tenure status	<ul> <li>Type, reference name/number, location and ownership including agreements or material issues with third parties such as joint ventures, partnerships, overriding royalties, native title interests, historical sites, wilderness or national park and environmental settings.</li> <li>The security of the tenure held at the time of reporting along with any known impediments to obtaining a licence to operate in the area.</li> </ul>	<ul> <li>The relevant tenements are 100% owned by Australian Vanadium Ltd (AVL)</li> <li>Bryah acquired the precious and base metal rights to the tenements from AVL in 2017 through a Mineral Rights Sale Agreement. AVL retains 100% rights in the V/U/Co/Cr/Ti/Li/Ta/Mn &amp; iron ore on the Gabanintha Project.</li> <li>At the time of reporting, there are no known impediments to obtaining a licence to operate in the area and the tenements are in good standing.</li> </ul>
Exploration done by other parties	Acknowledgment and appraisal of exploration by other parties.	<ul> <li>Dominion Mining Ltd completed significant exploration in the area, resulting in mining of the Gabanintha deposits immediately north of Tumblegum South between 1987 and 1992. Other workers have also completed significant exploration for gold in the immediate surrounds, including Metallica NL in 2001 who completed aircore drilling; Reward Minerals in 2005 – 2006 who completed 27 RC holes for 3,249 m and Kentnor Gold Ltd who commissioned a regional interpretation of the geophysics and field mapping, plus drilled 11 RC holes for 1,683 m to the north and east of Tumblegum South. No drilling from these phases of exploration about the rocks and gold controls in the local surrounds.</li> <li>Exploration by Australian Vanadium Limited (formerly Yellow Rock Resources) on the relevant tenement in respect to gold and base metals has included:         <ol> <li>Soil geochemistry sampling</li> <li>Induced Polarisation surveys</li> <li>RC drilling in 2013 (7 holes for 1,571 m), and</li> </ol> </li> </ul>
Geology	Deposit type, geological setting and style of mineralisation.	• The gold and base metals mineralisation is within Archaean greenstone-hosted shear zones (with or without stockwork gold-bearing Quartz-Carbonate veining) close to the contact between the mafic basalt, dolerite and ultramafic rock units in the Yilgarn Craton of Western Australia.
Drill hole Information	<ul> <li>A summary of all information material to the understanding of the exploration results including a tabulation of the following information for all Material drill holes:         <ul> <li>easting and northing of the drill hole collar</li> <li>elevation or RL (Reduced Level – elevation above sea level in metres) of the drill hole collar</li> <li>dip and azimuth of the hole</li> <li>down hole length and interception depth</li> <li>hole length.</li> </ul> </li> </ul>	Refer to Appendix 1 of this Announcement



Criteria	JORC Code explanation	Commentary
	• If the exclusion of this information is justified on the basis that the information is not Material and this exclusion does not detract from the understanding of the report, the Competent Person should clearly explain why this is the case.	
Data aggregation methods	<ul> <li>In reporting Exploration Results, weighting averaging techniques, maximum and/or minimum grade truncations (e.g. cutting of high grades) and cut-off grades are usually Material and should be stated.</li> <li>Where aggregate intercepts incorporate short lengths of high-grade results and longer lengths of low-grade results, the procedure used for such aggregation should be stated and some typical examples of such aggregations should be shown in detail.</li> <li>The assumptions used for any reporting of metal equivalent values should be clearly stated.</li> </ul>	<ul> <li>A nominal 0.5 g/t Au Cut-off grade was applied in reporting of significant intercepts.</li> <li>Intercepts reported are length weighted averages.</li> <li>No high-grade cuts have been applied to the reporting of exploration results.</li> <li>No metal equivalent values have been used.</li> </ul>
Relationship between mineralisation widths and intercept lengths	<ul> <li>These relationships are particularly important in the reporting of Exploration Results.</li> <li>If the geometry of the mineralisation with respect to the drill hole angle is known, its nature should be reported.</li> <li>If it is not known and only the down hole lengths are reported, there should be a clear statement to this effect (e.g. 'down hole length, true width not known').</li> </ul>	<ul> <li>Due to locally varying intersection angles between drill holes and lithological units all results are defined as downhole widths.</li> </ul>
Diagrams	Appropriate maps and sections (with scales) and tabulations of intercepts should be included for any significant discovery being reported These should include, but not be limited to a plan view of drill hole collar locations and appropriate sectional views.	See attached figures within this announcement.
Balanced reporting	Where comprehensive reporting of all Exploration Results is not practicable, representative reporting of both low and high grades and/or widths should be practiced to avoid misleading reporting of Exploration Results.	All exploration results are reported in Appendix 1 and previous ASX announcements.
Other substantive exploration data	Other exploration data, if meaningful and material, should be reported including (but not limited to): geological observations; geophysical survey results; geochemical survey results; bulk samples – size and method of treatment; metallurgical test results; bulk density, groundwater, geotechnical and rock characteristics; potential deleterious or contaminating substances.	Down hole geological information was recorded by the rig geologist at the time of drilling.
Further work	<ul> <li>The nature and scale of planned further work (e.g. tests for lateral extensions or depth extensions or large-scale step-out drilling).</li> <li>Diagrams clearly highlighting the areas of possible extensions, including the main geological interpretations and future drilling areas, provided this information is not commercially sensitive.</li> </ul>	Following a full review of the drilling and geological data, additional drilling may be undertaken by the Company at a future date.



#### Section 3 Estimation and Reporting of Mineral Resources

(Criteria listed in the preceding section also apply to this section.)

Criteria	JORC Code explanation	Commentary
Database Integrity	<ul> <li>Measures taken to ensure that data has not been corrupted by, for example, transcription or keying errors, between its initial collection and its use for Mineral Resource estimation purposes.</li> <li>Data validation procedures used.</li> </ul>	<ul> <li>Data validation has been undertaken by the company geologists that collected the field data, then it was again reviewed by the resource geologist for the Bryah drill campaigns in 2017 and 2019. Full paper records from the field are available for validation of the digital data. All original assay files are stored by Bryah on the company server as well as being loaded to the SQL database using DataShed™ software at which point normal database validation checks were performed.</li> <li>Data validation of the 2013 drill logging data was undertaken when converting the logging to codes in use in the Bryah database. All original assay files for the drilling are held by Bryah and these have been used to validate the data held in the company SQL database. Issues with two drill hole locations were discovered during the data validation process and as a result the holes were moved back to the planned location, which differed from the location provided by Australian Vanadium Limited (AVL) when the project was handed over to Bryah as part of the acquisition of various mineral rights from AVL. A drill blog created at the time of drilling and .kml files for Google Earth that were created during drilling confirmed that the planned location was correct, and the database location was incorrect.</li> </ul>
Site Visits	<ul> <li>Comment on any site visits undertaken by the Competent Person and the outcome of those visits.</li> <li>If no site visits have been undertaken indicate why this is the case.</li> </ul>	The competent person has visited site in October 2019 and has seen the exposed geology, the historic workings and inspected drill sample archives of Company drilling while still located at drill pads.



Criteria	JORC Code explanation	Commentary
Geological Interpretation	<ul> <li>Confidence in (or conversely, the uncertainty of) the geological interpretation of the mineral deposit.</li> <li>Nature of the data used and of any assumptions made.</li> <li>The effect, if any, of alternative interpretations on Mineral Resource estimation.</li> <li>The use of geology in guiding and controlling Mineral Resource estimation.</li> <li>The factors affecting continuity both of grade and geology.</li> </ul>	<ul> <li>The major lithologies at the deposit area have distinctive nickel populations and this has been used to discriminate between the host basalts, dolerite, komatiite basalt and serpentinised peridotite. These rock groups are also well documented in the records from mining of open pits immediately north of Tumblegum South. The logging of the drill holes by company geologists is broadly in agreeance with the lithologies defined by nickel geochemistry.</li> <li>Mineralised lodes are defined by the presence of gold in excess of 0.3 g/t, with occasional inclusions of material between 0.1 and 0.3 g/t Au. Where geological logging and the presence of anomalous gold this has been used to further define the major structures associated with gold mineralisation.</li> <li>Leapfrog GEO™ software was used to model the major lithologies and the gold lodes using numerical modelling for the lithologies, and vein modelling for the gold lodes.</li> <li>Lithologies are a mafic – ultramafic package within the greenstone rocks, striking north – south through northeast to southwest with a steep dip to the east. The major mineralisation structures either align with lithological contacts between the basalts and ultramafics, or are cross-structures between lithological contacts that strike east – west to southwest to northeast. There is some Archaean dolerite intruded into the contact between basalt and ultramafic in the north of the deposit that is the area of higher grade values in the main northeast – southwest lode (Min2). The Archaean dolerite may have provided fluid pathways and/or favourable geochemistry for gold deposition.</li> <li>There is adequate geological and geochemical data to have reasonable confidence in continuity of the major rock types and the orientation of the gold-bearing structures.</li> </ul>
Dimensions	The extent and variability of the Mineral Resource expressed as length (along strike or otherwise), plan width, and depth below surface to the upper and lower limits of the Mineral Resource.	<ul> <li>The Inferred Mineral Resource has a length of 420 m in the northeast – southwest direction, and 220 m in the east - west cross structure direction.</li> <li>The lodes which are oriented northeast – southwest have a minimum thickness of about 1 m, to a maximum of about 6 m.</li> <li>The lodes oriented east – west have a minimum thickness of about 1 m, to a maximum of about 10 m.</li> <li>The Inferred Mineral Resource extends to a maximum depth of 190 metres where there are the deepest drill holes with intersections between 100 and 150 metres from surface.</li> <li>A stope void model was created in 3D based on the drill intersections into the voids. The void area was removed from the mineralised shapes. There is uncertainty to the location of the edges of the stope where it lies between drill sections.</li> </ul>
Estimation and modelling techniques	• The nature and appropriateness of the estimation technique(s) applied and key assumptions, including treatment of extreme grade values, domaining, interpolation parameters and maximum distance of extrapolation from data points.	<ul> <li>Gold estimation was completed using ordinary kriging (OK) for the Mineral Resource estimate. Surpac<sup>™</sup> software was used to estimate grades for Au, Cu and Ag, using parameters derived from statistical and variography studies. Co-efficients of variation (COV) are high for all three elements for both lode orientations. Au COV for the main northeast-southwest lode is 2.6. For the main east – west lode it is 1.8. These COVs</li> </ul>



Criteria	JORC Code explanation	Commentary
	<ul> <li>If a computer assisted estimation method was chosen include a description of computer software and parameters used.</li> <li>The availability of check estimates, previous estimates and/or mine production records and whether the Mineral Resource estimate takes appropriate account of such data.</li> <li>The assumptions made regarding recovery of by-products.</li> <li>Estimation of deleterious elements or other non-grade variables of economic significance (e.g. sulphur for acid mine drainage characterisation).</li> <li>In the case of block model interpolation, the block size in relation to the average sample spacing and the search employed.</li> <li>Any assumptions about correlation between variables.</li> <li>Description of how the geological interpretation was used to control the resource estimates.</li> <li>Discussion of basis for using or not using grade cutting or capping.</li> <li>The process of validation, the checking process used, the comparison of model data to drill hole data, and use of reconciliation data if available.</li> </ul>	<ul> <li>reflect the geology where there is a high grade 'shoot' within lower grade surrounds for each modelled lode. Where high grade occurs however, there is good correlation between dill holes along that orientation.</li> <li>Drill spacing at about 25 m by 25 m has provided adequate data for estimation between data points. The maximum average distance of interpolation from data points is about 100 m, with most of the estimation informed by sample points less than 60 m away on average.</li> <li>Grade has been estimated into each lode individually, constrained by the lode model, from one metre composites within that lode. Downhole and directional variography were completed for the main lode in the northeast – southwest orientation, and for the main lode in the northeast – southwest orientation, and for the main lode is ub-parallel to each of these orientations, the variography from the main lodes was then applied to the sub-parallel lodes during estimation. Each lode orientation was assigned its own orientation ellipse for grade interpolation. The Au variogram used in the northeast – west lodes had two structures, with ranges of 19.5 and 40.6 m.</li> <li>Statistics for the percentiles within each lode indicated no extreme outliers were present in the Au, Cu or Ag values and as such no top cuts have been applied.</li> <li>No assumptions have been made regarding recovery of by-products.</li> <li>Cu, being a deleterious element during cyanide leach processing of Au, has also been estimated.</li> <li>The block model was created with parent blocks that are 20 m on northing, 10 m on easting and 5 m on RL. Sub-blocking to 0.625 m on each direction was allowed for volume control.</li> <li>Correlation matrices for statistics for each element in individual lodes shows a strong correlation between Ag and Cu, with a good but slightly weaker correlation between these two elements and Au. As such all elements within a domain used the same sample selection criteria for block grade estimation.</li> <li>Estimation of Au, Cu an</li></ul>
Moisture	• Whether the tonnages are estimated on a dry basis or with natural moisture, and the method of determination of the moisture content.	<ul> <li>Tonnages are estimated on a dry basis. They are generic values based on generally accepted averages of an SG of 3 as an average for mafic – ultramafic rocks, and an SG of 2.7 for the mineralised lodes, which is allowing for up to 15% quartz material within the shears on average affecting a density decrease from the mafic – ultramafic wall rocks.</li> <li>No studies have been completed on moisture content of the rock.</li> </ul>



Criteria	JORC Code explanation	Commentary
Cut-off parameters	The basis of the adopted cut-off grade(s) or quality parameters applied.	• The Inferred Mineral Resource is quoted at cut-off grades of 0.3 g/t Au and 1.0 g/t Au. These values were chosen as they contain tonnages estimated at an average grade greater than 2 g/t Au which is reasonably possible to mine through open pit mining, other economic factors notwithstanding.
Mining factors or assumptions	• Assumptions made regarding possible mining methods, minimum mining dimensions and internal (or, if applicable, external) mining dilution. It is always necessary as part of the process of determining reasonable prospects for eventual economic extraction to consider potential mining methods, but the assumptions made regarding mining methods and parameters when estimating Mineral Resources may not always be rigorous. Where this is the case, this should be reported with an explanation of the basis of the mining assumptions made.	<ul> <li>The deposit is considered potentially mineable using conventional open pit mining. The presence of historic open pits ranging from 0.2 km to 2.3 km north of the project demonstrate previous open pit extraction of deposits in the same geological package.</li> <li>It is assumed mining would be toll processed at an existing plant within 40 km of the project.</li> <li>Open-pit optimisations were completed as part of the support to categorise the resource as inferred.</li> </ul>
Metallurgical factors or assumptions	The basis for assumptions or predictions regarding metallurgical amenability. It is always necessary as part of the process of determining reasonable prospects for eventual economic extraction to consider potential metallurgical methods, but the assumptions regarding metallurgical treatment processes and parameters made when reporting Mineral Resources may not always be rigorous. Where this is the case, this should be reported with an explanation of the basis of the metallurgical assumptions made.	<ul> <li>To date no metallurgical testwork has been completed. Archive drill samples are to be collected from the field in the coming month to test via LeachWELL™ to determine Au recovery through cyanide leaching.</li> <li>Au mined in the Dominion Mining pits immediately to the north was extracted through conventional cyanide leach.</li> <li>There are currently no mineralogical indications (ie, abundant pyrrhotite or arsenopyrite) to indicate the gold is refractory.</li> </ul>
Environmental factors or assumptions	Assumptions made regarding possible waste and process residue disposal options. It is always necessary as part of the process of determining reasonable prospects for eventual economic extraction to consider the potential environmental impacts of the mining and processing operation. While at this stage the determination of potential environmental impacts, particularly for a greenfields project, may not always be well advanced, the status of early consideration of these potential environmental impacts should be reported. Where these aspects have not been considered this should be reported with an explanation of the environmental assumptions made.	<ul> <li>It is assumed mining would employ traditional waste dump stockpiling for disposal of waste and tailings material would be stored in a Tailings Storage Facility (TSF) at the location of processing. There are no known environmental impediments to this strategy.</li> </ul>
Bulk density	Whether assumed or determined. If assumed, the basis for the assumptions. If determined, the method used, whether wet or	Assigned SGs are generic values based on generally accepted averages of an SG of 3     as an average for mafic – ultramafic rocks, and an SG of 2.7 for the mineralised lodes,



Criteria	JORC Code explanation	Commentary
	<ul> <li>dry, the frequency of the measurements, the nature, size and representativeness of the samples.</li> <li>The bulk density for bulk material must have been measured by methods that adequately account for void spaces (vugs, porosity, etc), moisture and differences between rock and alteration zones within the deposit.</li> <li>Discuss assumptions for bulk density estimates used in the evaluation process of the different materials.</li> </ul>	<ul> <li>which is allowing for up to 15% quartz material within the shears on average affecting a density decrease from the mafic – ultramafic wall rocks.</li> <li>No studies on porosity of the rocks have been completed.</li> </ul>
Classification	<ul> <li>The basis for the classification of the Mineral Resources into varying confidence categories.</li> <li>Whether appropriate account has been taken of all relevant factors (ie relative confidence in tonnage/grade estimations, reliability of input data, confidence in continuity of geology and metal values, quality, quantity and distribution of the data).</li> <li>Whether the result appropriately reflects the Competent Person's view of the deposit.</li> </ul>	<ul> <li>The Mineral Resource is classified as Inferred, due to the following factors –         <ol> <li>Absence of any metallurgical testwork</li> <li>Absence of any SG measurements</li> <li>Absence of any diamond drilling or twin drill holes.</li> </ol> </li> <li>The spacing and quality of drill data is very good for an Inferred Resource and there is strong confidence in the geological continuity of the deposit lodes, however due to the factors listed above the Mineral Resource cannot be classified into Indicated without further work being done.</li> <li>The Competent Person believes that the classification is appropriate given confidence in the geological interpretation.</li> </ul>
Audits or reviews	The results of any audits or reviews of Mineral Resource estimates.	No audits have been undertaken on the Mineral Resource estimate. The estimate has been reviewed internally by other company geologists.
Discussion of relative accuracy/ confidence	<ul> <li>Where appropriate a statement of the relative accuracy and confidence level in the Mineral Resource estimate using an approach or procedure deemed appropriate by the Competent Person. For example, the application of statistical or geostatistical procedures to quantify the relative accuracy of the resource within stated confidence limits, or, if such an approach is not deemed appropriate, a qualitative discussion of the factors that could affect the relative accuracy and confidence of the estimate.</li> <li>The statement should specify whether it relates to global or local estimates, and, if local, state the relevant tonnages, which should be relevant to technical and economic evaluation.</li> <li>Documentation should include assumptions made and the procedures used.</li> <li>These statements of relative accuracy and confidence of the estimate should be compared with production data, where available.</li> </ul>	<ul> <li>The resource classification reflects the relative confidence in the Mineral Resource estimate by the Competent Person.</li> <li>Factors contributing to or detracting from the level of confidence have been outlined in the sections above.</li> <li>This is a global estimate.</li> <li>Assumptions made and procedures used have been outlined in the above sections.</li> <li>There is no reconciliation data available from mining. This is a maiden Mineral Resource estimate, in the lowest JORC 2012 category of Inferred.</li> </ul>