

High-Grade Manganese near Mount Labouchere

HIGHLIGHTS

- Reconnaissance sampling identifies high-grade manganese at a new prospect near **Mount Labouchere** in the Bryah Basin.
- 7 rock chip samples collected with 3 samples recording high-grade manganese over 45% Mn, with a highest value of **51.4% Mn**.
- Outcropping manganese mineralisation located 500 metres north of Brumby Creek Prospect. 3 additional rock chip samples collected with a highest value of **54.5% Mn.**
- Drilling of shallow manganese targets to commence in early 2019.

Bryah Resources Limited ("Bryah" or "the Company") is pleased to provide an update on manganese exploration activities within its Bryah Basin Project in central Western Australia.

In March 2018, the Company announced the expansion of its Bryah Basin Project exploration programme to include manganese. Since then a programme of ground reconnaissance work has been undertaken with the aim of identifying manganese occurrences and generating targets for follow-up exploration and drilling.

In October 2018, reconnaissance activities focussed on the north-western extensions of the Horseshoe Formation, mainly within E52/3349, with an area of interest identified from satellite imagery near Mount Labouchere (see Figure 1). A zone of outcropping manganese was identified in this area and mapping and sampling was completed. A total of 7 rock chips were collected from the area with three samples recording grades of **45.4% Mn**, **49.9% Mn** and **51.4% Mn**. Assay results are shown in Table 1 and in Figure 2.

The Mount Labouchere prospect is located on flat open terrain with excellent access, being within 700 metres of the Ashburton Downs Road.

In addition, a total of 3 rock chip samples were collected from an area 500 metres to the north of the recently identified Brumby Creek Prospect (*see ASX announcement dated 16 August 2018*). Laboratory results from one of the samples recorded an outstanding **54.5% Mn**, the highest manganese grade reported in sampling by the Company this year. Assay results are shown in Table 1 and in Figure 3.

The latest high-grade manganese recorded in both these areas is very encouraging.

Address Level 1, 85 Havelock Street West Perth WA 6005 Tel: +61 8 9321 0001 Email: info@bryah.com.au ASX Code: BYH ABN: 59 616 795 245 Shares on issue: 60,850,120 Latest Share Price: \$0.098 Market Capitalisation: \$5.5M

Projects

Bryah Basin – Copper, Gold, Manganese Gabanintha – Gold, Copper bryah.com.au



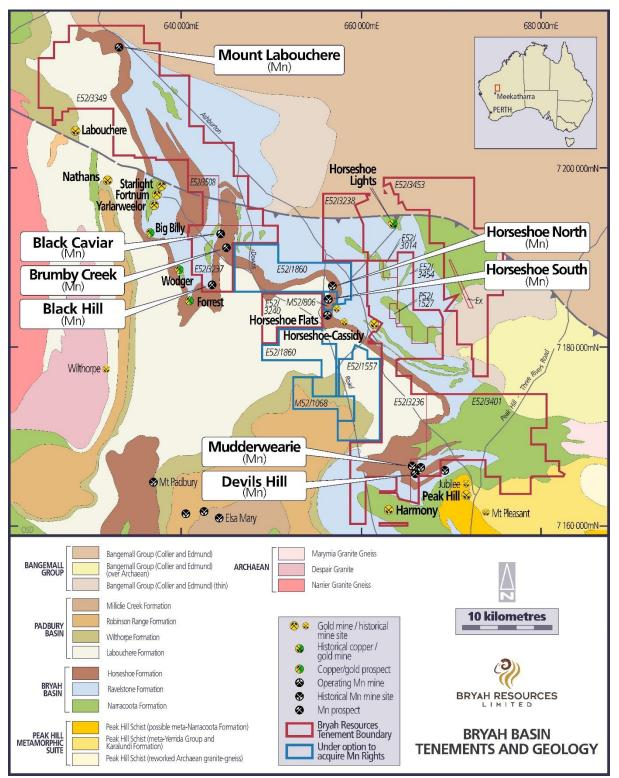


Figure 1 – Bryah Basin Tenements and Regional Geology Map



Local Geology

The Horseshoe Formation includes finely laminated ferruginous (hematitic) shale and siltstone, fine-grained quartz–feldspar wacke with interleaved iron formation and chert, graded quartz wacke, manganiferous shale, garnetiferous biotite–chlorite schist and garnetiferous iron-formation. Relatively high manganese contents are inferred from the abundant manganese oxide staining in weathered and lateritic rocks, and lateritic manganese ore has been mined at the Horseshoe South and Mount Padbury mines.¹

The Mt Labouchere manganese occurrence lies within the Horseshoe Formation and is indicative of channel style manganese deposition, consisting of cemented pisolites and more angular manganese lithics, overlying massive consolidated manganese. Although thinly bedded, in the region of 1-2 metres, it has the potential to be a shallow paleochannel deposit and amenable to simple mining. Geophysical surveys also show possible channel and lake type structures in the region.

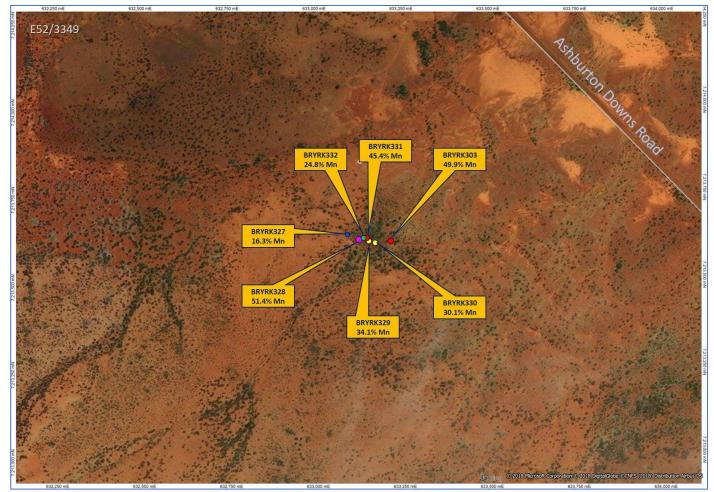


Figure 2 – Satellite imagery showing Mount Labouchere Prospect and rock chip sample points

¹ GSWA Report 59 - Geology and Mineralization of the Palaeoproterozoic Bryah and Padbury Basins Western Australia, by F. Pirajno, S. A. Occhipinti, and C. P. Swager, 2000



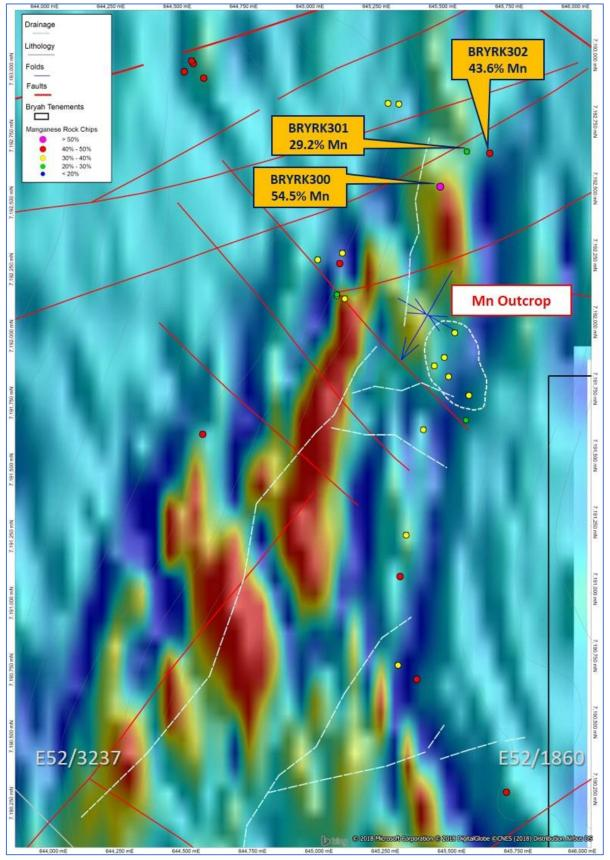


Figure 3 – VTEM imagery showing latest Brumby Creek Prospect results and conductive anomalies (red zones)



The identification of high-grade manganese in outcrops within the Horseshoe Formation at Mount Labouchere is considered to be significant as it demonstrates that the whole of the Horseshoe Formation, from the Mudderwearie and Devils Hill prospects in the south-east through to Mount Labouchere in the north-west, is prospective for high-grade manganese mineralisation. The Company has tenure over the majority of the Horseshoe Formation, with approximately 60 line kilometres of this linear feature under its control.

At Brumby Creek the recently completed airborne Versatile Time-domain Electromagnetic (VTEM) survey has identified a significant area with a conductive anomaly response. The conductive anomaly appears to lie along the axis of the Horseshoe Formation syncline and generally coincides with the alignment of the creek at the base of a broad valley. Rock chip sample BRYRK300, which graded an outstanding **54.5% Mn**, was collected from outcropping manganese close to the creek. The sample site appears to coincide with the northern portion of the VTEM conductive anomaly (see Figure 3).

The conductive zone is interpreted to be caused by geologically young scree deposits, which have potential for containing detrital manganese style mineralisation down slope from outcropping manganese occurrences on the upper slopes of the Horseshoe Formation.

Commenting on the latest results, Managing Director Neil Marston said:

"This year our manganese exploration work has successfully focussed on reconnaissance and sampling across a large part of the Horseshoe Formation. As a consequence we are now well set to undertake an extensive shallow drilling programme of several newly identified manganese targets, commencing in early 2019."

"Given our dominant land holding over the Horseshoe Range, Bryah Resources Limited has an excellent opportunity to define shallow economic manganese resources in the near future."

For Further Information, please contact

Neil Marston Managing Director

Tel: +618 9321 0001



Sample ID	Northing	Easting	Mn	Fe	Al ₂ O ₃	SiO ₂	Р
	mN	mE	%	%	%	%	%
Brumby Creek Pro	Brumby Creek Prospect						
BRYRK300	7192529	645471	54.48	4.53	1.86	0.45	0.03
BRYRK301	7192659	645573	29.23	23.02	4.93	5.97	0.10
BRYRK302	7192652	645659	43.69	4.69	7.36	7.97	0.07
Mount Labouchere Prospect							
BRYRK303	7213615	633207	49.94	9.68	1.04	0.68	0.23
BRYRK327	7213634	633082	16.31	41.89	1.33	1.68	0.74
BRYRK328	7213619	633115	51.35	7.46	1.2	0.49	0.48
BRYRK329	7213615	633144	34.14	16.00	6.63	8.49	0.15
BRYRK330	7213610	633162	30.08	29.59	0.72	0.64	0.45
BRYRK331	7213624	633138	45.35	14.42	0.7	0.42	0.46
BRYRK332	7213624	633129	24.82	33.27	1.56	1.74	0.50

Table 1 – Manganese Samples - Laboratory Results



About Bryah Resources Limited

In October 2017 Bryah Resources Limited was admitted to the official list on the Australian Securities Exchange (ASX). The Company is a copper-gold-manganese focused explorer with 2 projects located in central Western Australia, being the 720 km² Bryah Basin Project and the 202km² Gabanintha Project. In addition, the Company holds a one year option to acquire the historic Horseshoe South Manganese Mine and the Manganese mineral rights over a further 154km² of ground in the Bryah Basin.

The Bryah Basin is host to the high-grade copper-gold mines at DeGrussa, discovered by Sandfire Resources NL in 2009, and at Horseshoe Lights, which was mined up until 1994. The Bryah Basin also has several historical and current manganese mines.

Bryah Resources Limited's copper-gold exploration strategy is:

- to apply the best and latest exploration methods to evaluate the ground;
- to use high resolution geophysics to identify deeper structures and potentially mineralised zones, and
- to drill test targets below the depth of previous drilling.

At Gabanintha, Bryah holds the rights to all minerals except Vanadium/Uranium/Cobalt/Chromium/ Titanium/Lithium/Tantalum/Manganese & Iron Ore (Excluded Minerals). Australian Vanadium Limited retains 100% rights in the Excluded Minerals on the Gabanintha Project.

Competent Persons Statement

The information in this announcement that relates to Exploration Results is based on information compiled by Mr Rohan Williams, who is a Member of the Australasian Institute of Mining and Metallurgy. Mr Williams is an employee of Bryah Resources Limited ("the Company"). Rohan Williams has sufficient experience which is relevant to the style of mineralisation and type of deposit under consideration and to the activity which he is undertaking to qualify as a Competent Person as defined in the 2012 Edition of the 'Australasian Code for Reporting of Exploration Results, Mineral Resources and Ore Reserves'. Rohan Williams consents to the inclusion in this announcement of the matters based on his information in the form and context in which it appears.

Forward Looking Statements

This report may contain certain "forward-looking statements" which may not have been based solely on historical facts, but rather may be based on the Company's current expectations about future events and results. Where the Company expresses or implies an expectation or belief as to future events or results, such expectation or belief is expressed in good faith and believed to have a reasonable basis. However, forward looking statements are subject to risks, uncertainties, assumptions and other factors which could cause actual results to differ materially from future results expressed, projected or implied by such forward-looking statements. Readers should not place undue reliance on forward looking information. The Company does not undertake any obligation to release publicly any revisions to any "forward looking statement" to reflect events or circumstances after the date of this report, or to reflect the occurrence of unanticipated events, except as may be required under applicable securities laws.



Manganese Exploration and Sampling

JORC Code, 2012 Edition – Table 1 Exploration Results

Section 1 Sampling Techniques and Data

Criteria	JORC Code explanation	Commentary
Sampling techniques	 Nature and quality of sampling (e.g. cut channels, random chips, or specific specialised industry standard measurement tools appropriate to the minerals under investigation, such as down hole gamma sondes, or handheld XRF instruments, etc). These examples should not be taken as limiting the broad meaning of sampling. Include reference to measures taken to ensure sample representivity and the appropriate calibration of any measurement tools or systems used. Aspects of the determination of mineralisation that are Material to the Public Report. In cases where 'industry standard' work has been done this would be relatively simple (e.g. 'reverse circulation drilling was used to obtain 1 m samples from which 3 kg was pulverised to produce a 30 g charge for fire assay'). In other cases, more explanation may be required, such as where there is coarse gold that has inherent sampling problems. Unusual commodities or mineralisation types (e.g. submarine nodules) may warrant disclosure of detailed information. 	 Rock samples were collected with sample sizes of between 1kg and 5kg from recorded locations.
Drilling techniques	• Drill type (e.g. core, reverse circulation, open-hole hammer, rotary air blast, auger, Bangka, sonic, etc) and details (e.g. core diameter, triple or standard tube, depth of diamond tails, face-sampling bit or other type, whether core is oriented and if so, by what method, etc).	No drilling undertaken in this programme.
Drill sample recovery	 Method of recording and assessing core and chip sample recoveries and results assessed. Measures taken to maximise sample recovery and ensure representative nature of the samples. Whether a relationship exists between sample recovery and grade and whether sample bias may have occurred due to preferential loss/gain of fine/coarse material. 	No drilling undertaken in this programme.
Logging	 Whether core and chip samples have been geologically and geotechnically logged to a level of detail to support appropriate Mineral Resource estimation, mining studies and metallurgical studies. Whether logging is qualitative or quantitative in nature. Core (or costean, channel, etc) photography. The total length and percentage of the relevant intersections logged. 	No drilling undertaken in this programme.
Sub-sampling techniques and sample preparation	 If core, whether cut or sawn and whether quarter, half or all core taken. If non-core, whether riffled, tube sampled, rotary split, etc and whether sampled wet or dry. For all sample types, the nature, quality and appropriateness of the sample preparation technique. Quality control procedures adopted for all sub-sampling stages to maximise representivity of samples. Measures taken to ensure that the sampling is representative of the in-situ material collected, including for instance results for field duplicate/second-half sampling. Whether sample sizes are appropriate to the grain size of the material being sampled. 	The sample sizes are considered appropriate to correctly represent the surface manganese mineralisation.



Criteria	JORC Code explanation	Commentary
Quality of assay data and laboratory tests	 The nature, quality and appropriateness of the assaying and laboratory procedures used and whether the technique is considered partial or total. For geophysical tools, spectrometers, handheld XRF instruments, etc, the parameters used in determining the analysis including instrument make and model, reading times, calibrations factors applied and their derivation, etc. Nature of quality control procedures adopted (e.g. standards, blanks, duplicates, external laboratory checks) and whether acceptable levels of accuracy (i.e. lack of bias) and precision have been established. 	 Laboratory checks and samples containing standards were included in the analyses.
Verification of sampling and assaying	 The verification of significant intersections by either independent or alternative company personnel. The use of twinned holes. Documentation of primary data, data entry procedures, data verification, data storage (physical and electronic) protocols. Discuss any adjustment to assay data. 	No drilling undertaken in this programme.
Location of data points	 Accuracy and quality of surveys used to locate drill holes (collar and down-hole surveys), trenches, mine workings and other locations used in Mineral Resource estimation. Specification of the grid system used. Quality and adequacy of topographic control. 	 All sample locations were located by the Field Geologist using a conventional hand-held GPS. The grid system for the Bryah Project is MGA_GDA94 Zone 50.
Data spacing and distribution	 Data spacing for reporting of Exploration Results. Whether the data spacing and distribution is sufficient to establish the degree of geological and grade continuity appropriate for the Mineral Resource and Ore Reserve estimation procedure(s) and classifications applied. Whether sample compositing has been applied. 	 As this programme was a reconnaissance programme the sample results are indicative in nature and are not necessarily representative of the surrounding geology. Outcrop samples were not composited.
Orientation of data in relation to geological structure	 Whether the orientation of sampling achieves unbiased sampling of possible structures and the extent to which this is known, considering the deposit type. If the relationship between the drilling orientation and the orientation of key mineralised structures is considered to have introduced a sampling bias, this should be assessed and reported if material. 	No drilling undertaken in this programme, so the relationship of samples collected to geological structures is not known.
Sample security	The measures taken to ensure sample security.	 The samples collected were placed in calico bags and transported to the relevant Perth laboratory by courier. Sample security was not considered a significant risk.
Audits or reviews	The results of any audits or reviews of sampling techniques and data.	 The Company database has been compiled from primary data by independent database consultants and was based on original assay data and historical database compilations. A regular review of the data and sampling techniques is carried out internally.



Section 2 Reporting of Exploration Results

(Criteria listed in the preceding section also apply to this section.)

Criteria	JORC Code explanation	Commentary
Mineral tenement and land tenure status	 Type, reference name/number, location and ownership including agreements or material issues with third parties such as joint ventures, partnerships, overriding royalties, native title interests, historical sites, wilderness or national park and environmental settings. The security of the tenure held at the time of reporting along with any known impediments to obtaining a licence to operate in the area. 	 The relevant tenements (E52/3237 and E52/3349) are 100% owned by Bryah Resources Limited. At the time of reporting, there are no known impediments to obtaining a licence to operate in the area and the tenement is in good standing.
Exploration done by other parties	Acknowledgment and appraisal of exploration by other parties.	 The manganese deposits in the region were discovered during the gold rush period between 1897 and 1911 however were of little interest to explorers at the time. Mining operations between 1948 and 1967 received the focus of early exploration. Manganese exploration conducted by BHP Limited, King Mining Corporation Ltd, Valiant Consolidated Ltd and various others since the 1960's was concentrated mainly around the historic pits at Elsa Group, Millidie, Horseshoe South, Mudderwearie and Ravelstone. Tuart Resources Limited and Peak Hill Manganese Pty Ltd undertook regional exploration over a large portion of the Bryah and Padbury Basins in the period after 2000, identifying numerous manganese anomalies from satellite imagery and aerial photography. Only limited on-ground exploration of many of these anomalies was undertaken.
Geology	Deposit type, geological setting and style of mineralisation.	• These manganese occurrences are within the Lower Proterozoic Bryah and Padbury Basins. Manganese deposits are a product of prolonged weathering and oxidation of sedimentary rocks and chemical concentration and re-deposition of manganese within ancient drainage systems. Most of the manganese deposits are remnants of former drainage palaeochannels. Although detailed surveys have not been completed, the location of most manganese deposits appears to be at about the elevation of the former palaeosurface. These deposits are now left as hilltop mesas or cappings (inverted relief).



Criteria	JORC Code explanation	Commentary
Drill hole Information	 A summary of all information material to the understanding of the exploration results including a tabulation of the following information for all Material drill holes: easting and northing of the drill hole collar elevation or RL (Reduced Level – elevation above sea level in metres) of the drill hole collar dip and azimuth of the hole down hole length and interception depth hole length. If the exclusion of this information is justified on the basis that the information is not Material and this exclusion does not detract from the understanding of the report, the Competent Person should clearly explain why this is the case. 	No drilling undertaken in this programme.
Data aggregation methods	 In reporting Exploration Results, weighting averaging techniques, maximum and/or minimum grade truncations (e.g. cutting of high grades) and cut-off grades are usually Material and should be stated. Where aggregate intercepts incorporate short lengths of high grade results and longer lengths of low grade results, the procedure used for such aggregation should be stated and some typical examples of such aggregations should be shown in detail. The assumptions used for any reporting of metal equivalent values should be clearly stated. 	 No high-grade cuts have been applied to the reporting of exploration results. No metal equivalent values have been used.
Relationship between mineralisation widths and intercept lengths	 These relationships are particularly important in the reporting of Exploration Results. If the geometry of the mineralisation with respect to the drill hole angle is known, its nature should be reported. If it is not known and only the down hole lengths are reported, there should be a clear statement to this effect (e.g. 'down hole length, true width not known'). 	 As this programme was a limited programme of reconnaissance sampling no relationships can be established.
Diagrams	• Appropriate maps and sections (with scales) and tabulations of intercepts should be included for any significant discovery being reported These should include, but not be limited to a plan view of drill hole collar locations and appropriate sectional views.	See attached figures within this announcement.
Balanced reporting	Where comprehensive reporting of all Exploration Results is not practicable, representative reporting of both low and high grades and/or widths should be practiced to avoid misleading reporting of Exploration Results.	All results are reported without any cut-off grades.
Other substantive exploration data	Other exploration data, if meaningful and material, should be reported including (but not limited to): geological observations; geophysical survey results; geochemical survey results; bulk samples – size and method of treatment; metallurgical test results; bulk density, groundwater, geotechnical and rock characteristics; potential deleterious or contaminating substances.	No other exploration data available.
Further work	 The nature and scale of planned further work (e.g. tests for lateral extensions or depth extensions or large-scale step-out drilling). Diagrams clearly highlighting the areas of possible extensions, including the main geological interpretations and future drilling areas, provided this information is not commercially sensitive. 	 Drilling has been planned by the Company but not undertaken to date.